WESTERN DISTRICT:

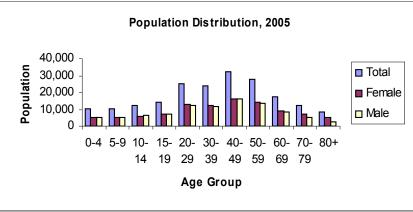
Demographics

Population

The distribution of age, race, and gender in a population is a basic consideration in defining public health priorities, as many health behaviors and outcomes differ by these factors

	Western District Number	Western District: % of Maine	Maine State
Total Population	194,687	14.7%	1,321,574
Population Density (People/Square Mile)	45.9	N/A	42.8

Source: 2006 U.S. Census



Source: 2005 U.S. Census

Age Group:	0-4	5-9	10-1	15-1	20-29	30-39	40-49	50-59	60-69	70-7	80+
			4	9						9	
Distric											
t	5.3%	5.4%	6.3%	7.3%	12.9%	12.4%	16.5%	14.3%	8.8%	6.5%	4.2%
State	5.1%	5.4%	6.3%	7.1%	11.9%	12.5%	16.8%	15.0%	9.1%	6.5%	4.2%
Distric	10,3	10,5	12,2	14,1	25,12	24,11	32,10	27,78	17,15	12,5	8,15

Population Distribution by Age Group in District and State

MAINE CDC – December 2007

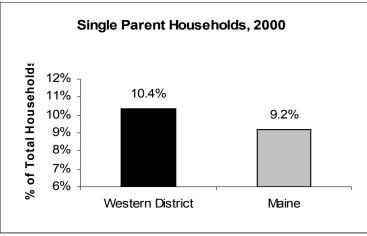
t	26	47	95	85	3	7	6	8	7	40	7
State	67,6	70,7	82,8	93,7	157,8	165,5	222,6	198,7	119,7	86,2	55,7
	60	65	08	88	10	90	43	10	80	41	10

Source: 2005 U.S. Census

Race and Ethnic Distribution by District and State

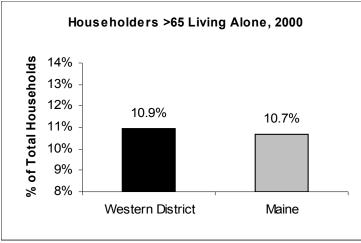
	White	Blac k	Americ an Indian & Alaska n Native	Asia n	Native Hawaiia n & Pacific Islander	Two or More Race s	Non- Hispani c	Hispa nic	Franco- Americ an*
Distri									39.1%
ct	97.1%	0.9%	0.3%	0.6%	0.0%	1.1%	99.0%	1.0%	
State	96.9%	0.8%	0.6%	0.8%	0.0%	0.9%	99.0%	1.0%	22.8%
Distri	188,79	1,76		1,09					58,457
ct	3	1	602	1	64	2,060	192,336	2,035	
State	1,280,7	9,94		10,8		12,14	1,308,46		291,272
	76	6	7,293	93	455	2	0	13,045	

Source: 2005 U.S. Census, *2000 U.S. Censu

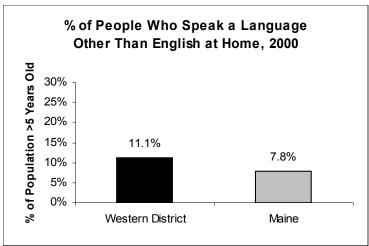


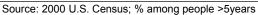
Source: 2000 U.S. Census

MAINE CDC – December 2007



Source: 2000 U.S. Census





	Western Maine District Number	Western Maine District Percent (± Margin of Error)	Maine State Percent (± Margin of Error)
Total Households	76,148		
Single-Parent Households (With Children <18)	7,887	10.4 (±0.2)	9.2 (±0.1)
Householder >65 Living Alone	8,317	10.9 (±0.2)	10.7 (±0.1)
People Who Speak a Language Other Than English At Home (>5 Years Old)	19,771	11.1 (±0.2)	7.8 (±0.1)

Source: 2000 U.S. Census